Progress & Use of GIS...

 Agricultural Commissioner / Director of Weights & Measures...









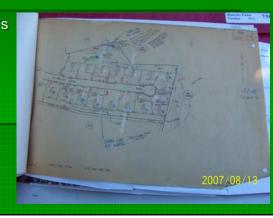


Benefits of change...

 A look at how using GIS improves accuracy, efficiency and documentation


Older Methods & Equipment

 Assessor's printed mapbook pages, bound in field folders.



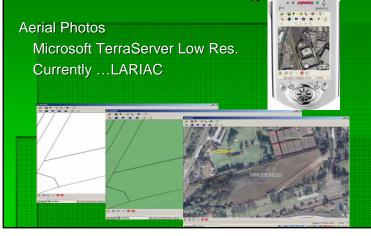
Assessor's Mapbook with inspection report form

 The data for each job & inspection is recorded on adjacent pages.
Z007/08/13





ArcPad Ortho Images





Past method of finding Property Lines

200 foot tape measure



Rarely used equipment





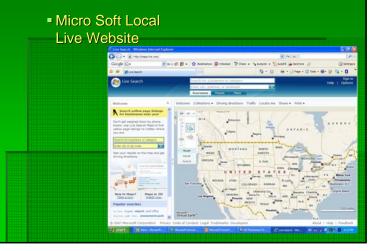
Current Data & Programs







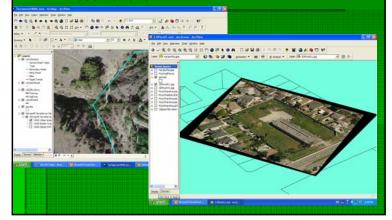
Microsoft Local Live Website





ESRI ArcGIS, 3-D Analyst

 Printed maps, Mobile Support, Presentations



Mobile Devices

- ESRI ArcPad 7
- Dell Axim X50v
- 7-Inspectors & Foremen



GPS Receivers


- Teletype 2851
- Bluetooth
- WAAS Enabled
- Various older GPS models.





Innovative Use of Oblique Angle Image

 Projection of Oblique Angle Image





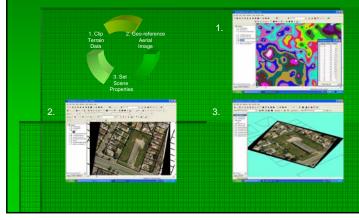
Pico Rivera Warehouse

Property Contamination Clean-up Closing
Community Views Project Detail



Main Steps of Image Rotation

to match existing artist rendering



Limit Angle of change





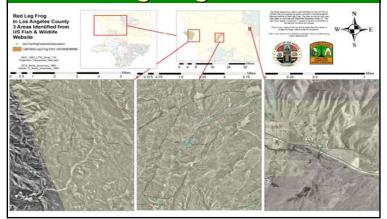
Weed & Brush Clearance Project

Illustrate a Proposed Brush Clearance Area
Discussion of clearance issues with a 3-D visual aide



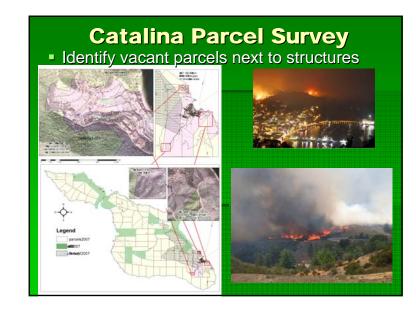


Los Angeles County Habitat of Red-Leg Frog

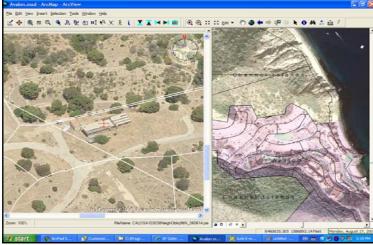


Inspector's Weed Abatement Zones





Selecting Catalina Parcels



<section-header><section-header><list-item><list-item>