

LiDAR Project - Status Update

Thom S. Salter, CP, PSM
VP, Mapping and Photogrammetry

Carl L. Schoenthal, PE Project Manager



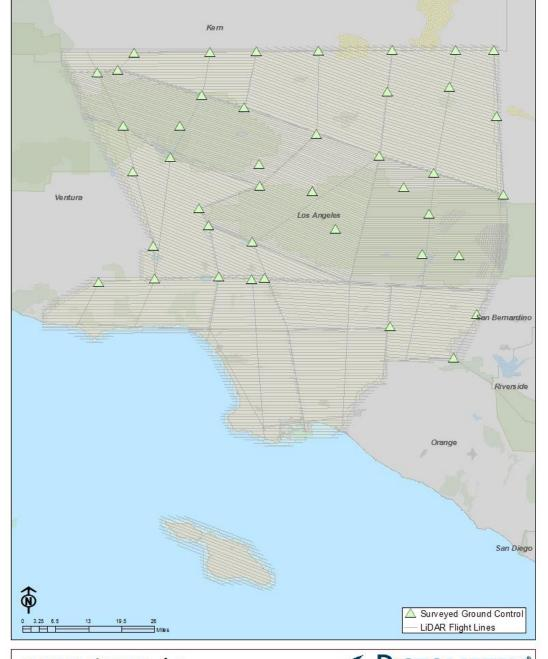
LiDAR Project Overview – Current Status

- Task 1: Survey Planning COMPLETED
- Task 2: Ground Control Survey COMPLETED
- Task 3: Data Acquisition COMPLETED
- Task 4: Data Processing COMPLETED
- Task 5: Classification 75% COMPLETE
- Task 6: Formal Quality Control UNDERWAY
 - Accuracy Verification
- Task 7: Terrain Mapping UNDERWAY
 - DEM/DSM/Contours
- Task 8: Final Quality Review and Delivery SEPTEMBER NOVEMBER



Completed Tasks

- Task 2: Ground Survey
 - Completed
- Task 3: LiDAR Data Acquisition
 - Completed March 2016
- Task 4: Data Processing
 - Applanix PosPac
 - Trajectory Post Processing
 - Optech LMS
 - Laser Mapping Suite
 - Calibration and Matching
 - Completed June 2016



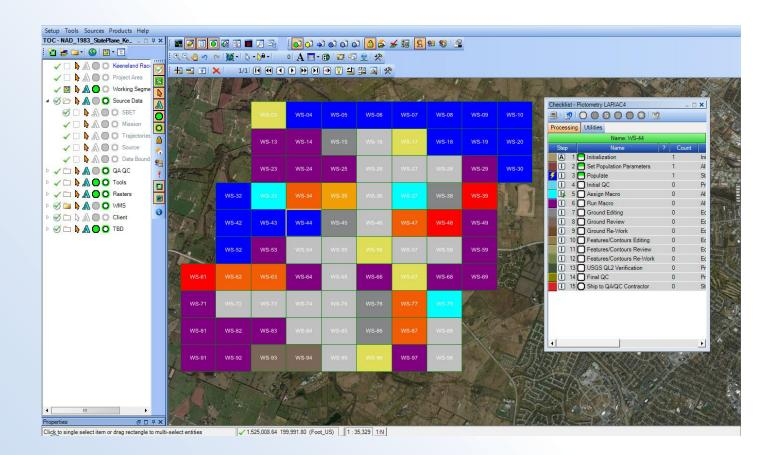


Updated: 10/7/2015



Current Tasks

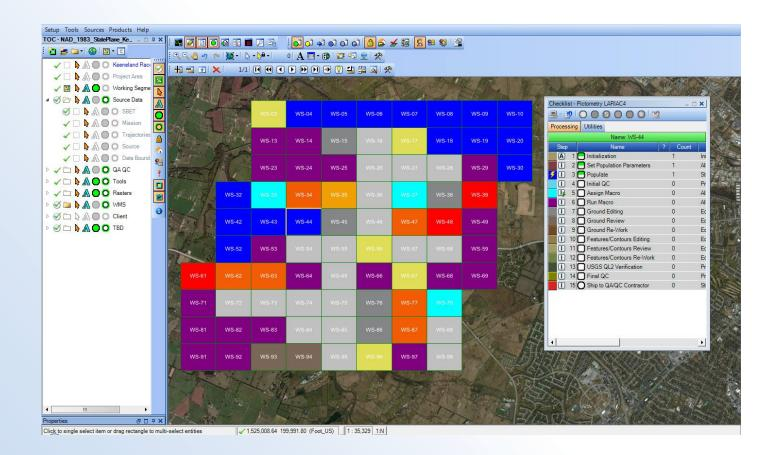
- Task 5: Classification
 - GeoCue
 - Manage Classification
 Process through TerraSolid
 - LP360
 - Quality Review and Reporting
 - 75% Complete
 - Scheduled to complete in August 2016





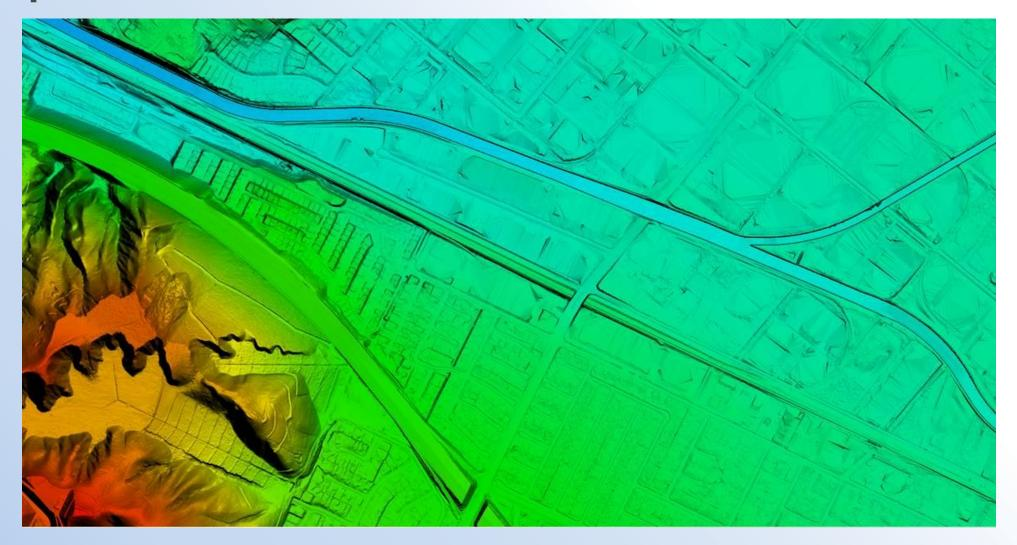
Current Tasks

- Task 6: Quality Control
 - Dewberry
 - Classified LiDAR
 - Breaklines / DEM
 - Terrain Mapping
- Task 7: Terrain Mapping
 - Hydrography Protocols
 - Breaklines
 - DEM
 - Contours 1' or 2'



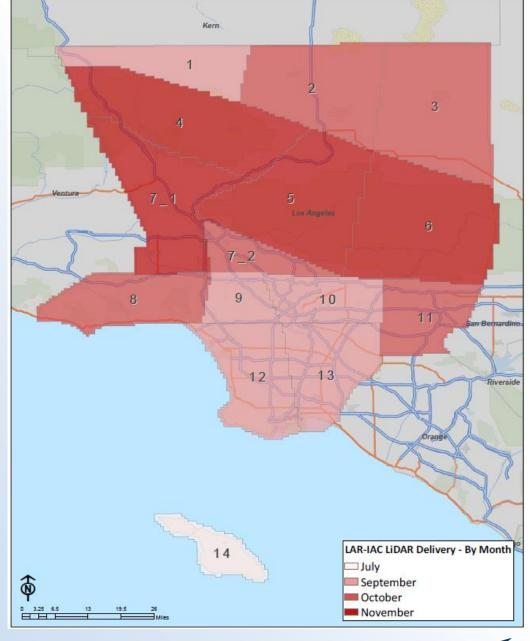


Sample Data





Projected Delivery Areas





Final Delivery Schedule

SLDS Participant	End User Projected Delivery Date	SLDS Participant	End User Projected Delivery Date
Catalina Conservancy	8/1/2016	City of Torrance	9/27/2016
City of West Hollywood	9/21/2016	LA Air Force Base	9/27/2016
City of Cerritos	9/17/2016	Palos Verdes Conservancy	9/27/2016
City of Lakewood	9/17/2016	City of Inglewood	9/27/2016
City of Norwalk	9/17/2016	City of Temple City	9/26/2016
City of Signal Hill	9/17/2016	City of Covina	10/14/2016
City of Carson	9/27/2016	City of Downey	10/14/2016
City of El Segundo	9/27/2016	City of Industry	10/14/2016
City of Gardena	9/27/2016	City of Whittier	10/14/2016
City of Hermosa Beach	9/27/2016	City of Culver City	11/7/2016
City of Long Beach	9/27/2016	City of Malibu	11/7/2016
City of Manhattan Beach	9/27/2016	City of Santa Monica	11/7/2016
City of Rancho Palos Verdes	9/27/2016	City of Westlake Village	11/7/2016
City of Redondo Beach	9/27/2016	City of Burbank	11/7/2016



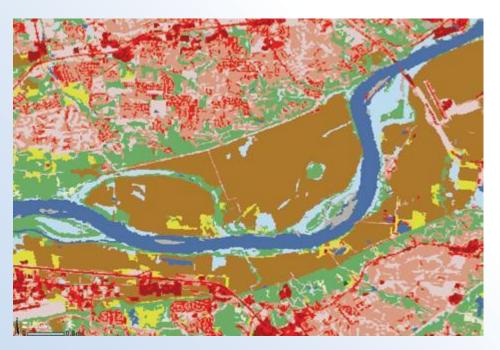
Final Delivery Schedule

SLDS Participant	End User Projected Delivery Date	SLDS Participant	End User Projected Delivery Date
City of Glendale	11/7/2016	California State University Long Beach	11/30/2016
City of La Canada Flintridge	11/7/2016	City of Beverly Hills	11/30/2016
City of Arcadia	11/11/2016	City of Los Angeles	11/30/2016
City of Azusa	11/11/2016	City of Santa Clarita	11/30/2016
City of Claremont	11/11/2016	LA County Metropolitan Transit Authority	11/30/2016
City of Duarte	11/11/2016	LA County Sanitation District (NTA)	11/30/2016
City of Pasadena	11/11/2016	Loyola Marymount University	11/30/2016
City of San Dimas	11/11/2016	Newhall Land and Farming	11/30/2016



Land Cover Project Overview

- Phase 1: Project Initiation
- Phase 2: High Resolution Land-Cover Mapping
- Phase 3: QA/QC and Accuracy Assessment





Land Cover Project Overview – Status Update

- Phase 1: Project Initiation UNDERWAY
- Phase 2: High Resolution Land-Cover Mapping November to February
 2017
 - Pilot Area Testing areas identified in Blocks 13 & 14, completed by end of October
 - LiDAR Data supplied in blocks
- Phase 3: Finish QA/QC and Accuracy Assessment March 2017



Thank you!



