Dave Peck Regional Technical Manager – CA/HI/NV



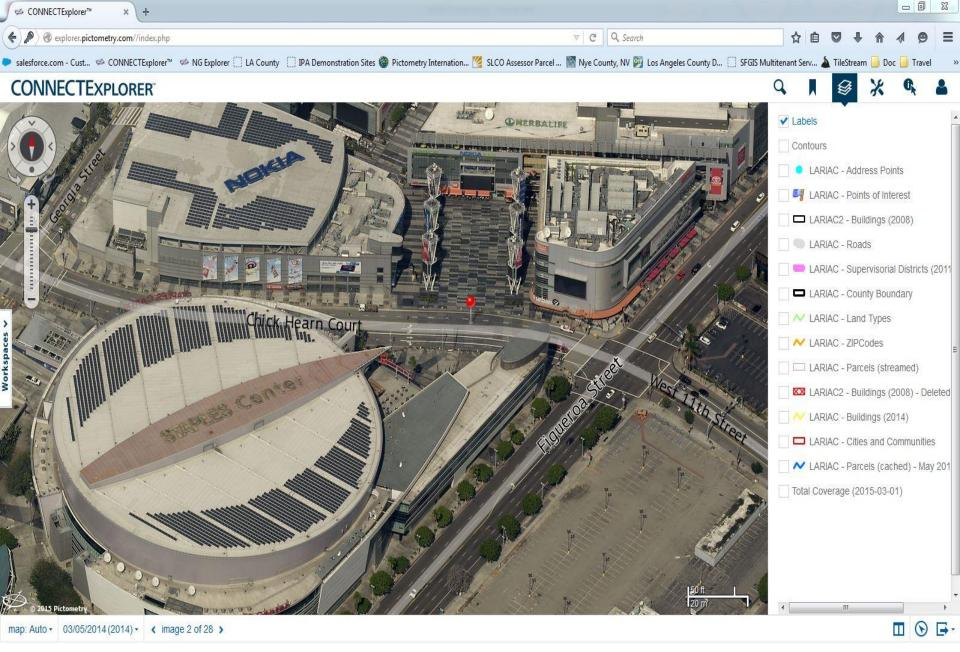


LARIAC 4 Status Update & User Group Meeting January 28th, 2016

Pictometry Overview & Deployment Options

- Pictometry Connect
 - Connect Explorer Next Generation
 - LARIAC Training & Dates
- Deployment Options
 - Integrated Pictometry Application (IPA)
 - Mobile Applications (iOS, Android)
 - Pictometry Widget Web App Builder









Notes on Explorer

History of Pictometry Connect

Pictometry Online

Pictometry Connect Explorer Version 1

Pictometry Connect Explorer Version 2

Why Are We Launching a New Version

What Happens To POL & Explorer

COM Pass Is Not Affected

Will My Login Information Change

http://explorer.pictometry.com//index.php



Understanding Usage

	Ge	neral Usage Repo	ort	
Organization LA C	LA County Regional Planning			
Start Date 10-0	1-2015			
End Date 01-0	01-01-2016			
A County Regional Planni	ng			
Name	Logins	CONNECT Image Views	CONNECT Searches	Legacy (POL) Image Views
Chris Momeau	1	32	0	0
Dan Hoffman	50	263	5	0
Edward Rojas	24	134	24	0
Gateway App Production C169157	21,730	0	0	<u></u> 0
Gina Natoli	1	12	2	0
Guest Guest	935	2	0	3,281
Lariac Guest	569	2,399	159	1
Nick Franchino	24	529	19	11
Ramon Medenilla	7	35	0	0
Roman Arellano	16	1,141	0	1
Organization Total	23357	4547	209	3294

Report run: 1/27/16 7:27:24 PM EST



New In Explorer

ADMIN

Switchback from CONNECTAdmin to CONNECTExplorer

SEARCH/IDENTIFY

The pan tool is now known as the **Select Tool**. More on this in Workspaces section.

There is now a **CLEAR ALL** option when you perform a search or an identify function. This will erase highlighted features, identify area (red box/line/circle) and results that appear in the right-hand pane. It is found in the Options menu in both the Identify and Search panels.

You can Identify multiple features that are non-contiguous (not touching).

Measurement Tools/Annotations

The **Select Tool** allows you to enter "edit mode" of a previously pinned measurement or annotation with a simple click on the object.

You can now set the radius of the circle annotation using the same Select Tool as mentioned above.

Text annotations can be multi-line now.



Explorer Training & Dates

- Explorer Training Overview Learning Objectives
 Understand the functions of CONNECTExplorer
 Understand how the analytical tools can help increase productivity and efficiency on a daily basis
- Training throughout Los Angeles February 22nd February 26th In Person Monday, 2/22 Downtown 2 classes/2 hours long/25 attendees each https://www.wejoinin.com/sheets/teryn

Tuesday, 2/23 – Pasadena – 2 classes /2 hours long/12 attendees each

https://www.wejoinin.com/sheets/ozcwc

Wednesday, 2/24 – Santa Clarita – 4 classes/1½ hours long/12 attendees each—https://www.wejoinin.com/sheets/qatii

Wednesday, 2/24 & Thursday, 2/25 – Long Beach – 4 classes/2 hours long (2 per day)/20 attendees each – https://www.wejoinin.com/sheets/xkjem

Thursday, 2/25 - Arcadia - 2 classes/2 hours long/16 attendees each -

https://www.wejoinin.com/sheets/fxvzr

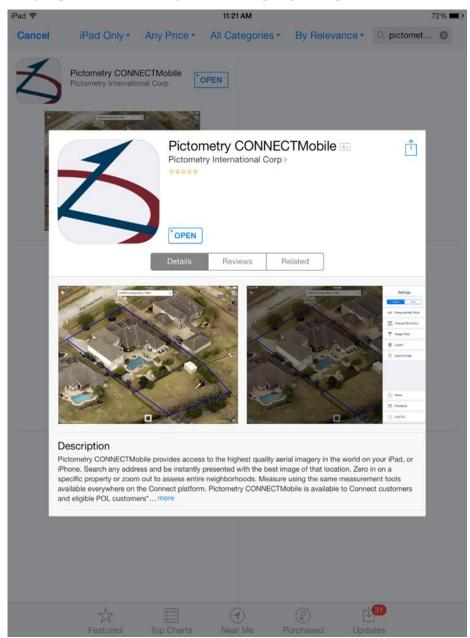
Friday, 2/26 — **Downtown** — 2 classes/2 hours long/**25 attendees each** (same venue as Monday) - https://www.wejoinin.com/sheets/teryn

Pictometry Hosted Webinars:

www.pictometry.com/training

• LARIAC Technology Reviews......Getting the most out of your LARIAC investment

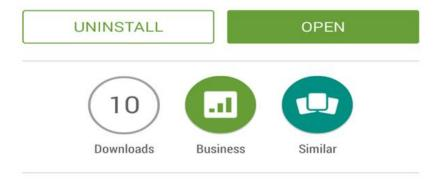
CONNECTMobile







Pictometry CONNECTMobile Pictometry International, Corp.



Access to the highest quality aerial imagery in the world on your Android Device

READ MORE





IPA - Integrated Pictometry Application (w/Analytics)

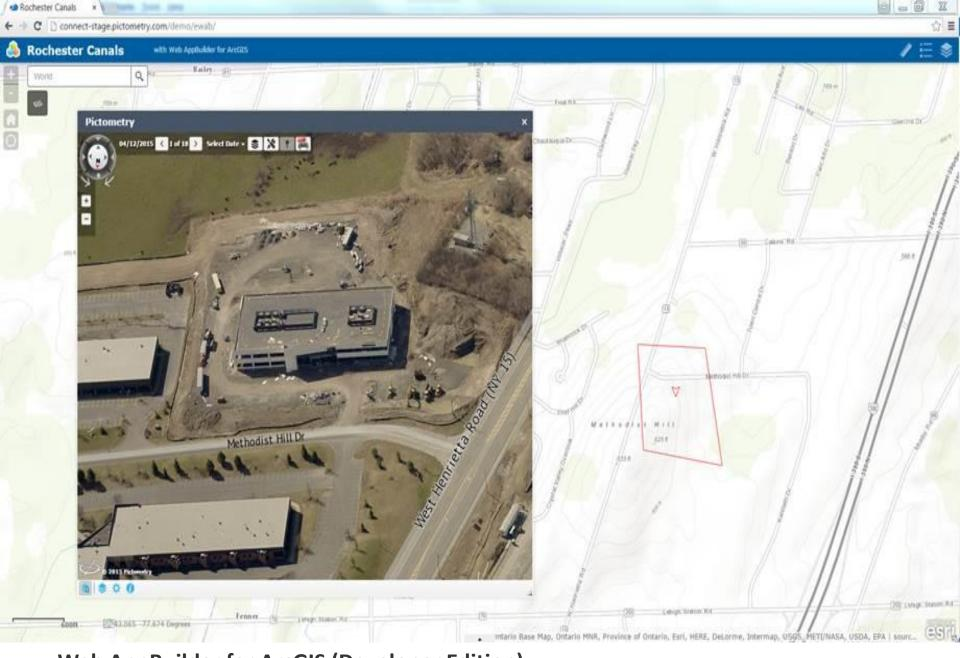
Embeded iFrame





Custom Application – LA City Bldg & Safety





Web AppBuilder for ArcGIS (Developer Edition).



Questions?

Contact Information

Dave Peck - Regional Technical Manager - CA/HI/NV david.peck@pictometry.com
562.619.2042

Brian Garcia – District Manager – CA/AZ/NM
brian.garcia@pictometry.com
602.206.4711

